# TANKA-A RELIABLE SYSTEM OF RAINWATER HARVESTING IN THE INDIAN DESERT

ROT

N.S. VANGANI K.D. SHARMA P.C. CHATTERJI



CENTRAL ARID ZONE RESEARCH INSTITUTE JODHPUR - 342 003 CAZRI Publication No. 33 January, 1988

Publication Committee

P.K. Ghosh: ChairmanI. Prakash: MemberS. Kathju: MemberR.K. Abichandani: MemberSr. Accounts Officer (P.N. Vali): Ex-officio memberSr. Administrative Officer (S.N. Jha): Ex-officio member

Published by the Director, Central Arid Zone Research Institute, Jodhpur. Printed by M/s Cheenu Enterprise, Jodhpur, at Rajasthan Law Weekly Press, Jodhpur.

## CONTENTS

Introduction	•	1
History of tanka	•	1
Benefits of tanka	•	1
Present status of tanka		2
<ul><li>4.1 Size of <i>tanka</i> and construction materials</li><li>4.2 Preparation of catchments</li></ul>	•	3 3
Improved design of tanka		4
<ul> <li>5.1 Rainfall</li> <li>5.2 How much water ? Technical versus economic efficiency.</li> <li>5.3 Suitable design of tanka</li> <li>5.4 Constructional details</li> <li>5.5 Maintenance and after care</li> </ul>	• • •	4 4 5 6
Appendix 6.1 Estimated cost of 200 m <sup>3</sup> <i>tanka</i>	•	8
	History of tanka Benefits of tanka Present status of tanka 4.1 Size of tanka and construction materials 4.2 Preparation of catchments Improved design of tanka 5.1 Rainfall 5.2 How much water ? Technical versus economic efficiency. 5.3 Suitable design of tanka 5.4 Constructional details 5.5 Maintenance and after care Appendix	History of tanka.Benefits of tanka.Present status of tanka.4.1 Size of tanka and construction materials.4.2 Preparation of catchments.Improved design of tanka.5.1 Rainfall.5.2 How much water ? Technical versus economic efficiency.5.3 Suitable design of tanka.5.4 Constructional details.5.5 Maintenance and after care.Appendix.

6.2 Estimated cost of 21 m<sup>3</sup> tanka

## Tanka-A Reliable System of Rainwater Harvesting in the Indian Desert

#### Introduction

Water is the most precious commodity in the arid regions due to prevalence of unfavourable hydrometeorological conditions. In western Rajasthan, particularly in Barmer district, the quantities of water available from various sources such as surface water and groundwater are not sufficient even for drinking purpose. Over and above the insufficient quantity, the groundwater is moderately to highly saline over a large area. For nearly 76 per cent of the area of the district, the total dissolved salts (T.D.S.) in ground water range from 1500 to 10,000 ppm. For survival under such conditions, people have been depending on rainwater harvesting (RWH) in the form of small ponds (Nadis), reservoirs, underground tanks (tankas), Khadins etc. either for drinking purposes or for agriculture, since time immemorial.

The people of the district, by and large, reside in scattered settlements (*dhanis*) particularly in the western, northwestern and southern parts where sand dunes, interdunal plains and undulating sandy plains are the dominant land forms. Under such conditions it is inconceivable that organised and costly water supply schemes will be a feasible proposition to fully meet the drinking water requirements of the human and livesock populations. Therefore, in this area, the traditional techniques of rain water harvesting developed by the local people, mainly *nadis*, *tankas* and *beries* have to be developed. Such systems provide convenient, moderately clean and sweet water for drinking which eliminates the need to scavenge for water in the hot months. Out of the different forms of rainwater harvesting stated above only *tankas* will be discussed in this monograph.

### 2. History of tanka

The history of marwar reveals that the rainwater harvesting practice in the form of Baoris and talabs was much earlier than of tankas. Rao Jodhaji constructed a talab (Ranisar) near Jodhpur fort during 1520 A.D. (Marwar Ra Pargana Re vigat, part - I). The first known construction of tanka in this region was during the year 1607 A.D. by Raja Sursinghji in village Vadi ka Melan. Further in the Mehrangarh fort at Jodhpur a tanka was constructed during the regime of Maharaja Udaisinghji in the year 1759 A. D. However, during the great famine of 1895-96 the construction of tankas was taken up on a wider scale in this region.

## 3. Benefits of tanka

Rainwater harvesting in a *tanka* offers the advantages of private ownership without losing economics of size. This means that for drinking needs these

are to be based on individual household facilities. However, if such a facility is provided on a community basis it needs the cooperation of all concerned to operate it in a similar way as they operate wells. Under circumstances when the source is publicly owned, gets filled to an unpredictable level, it is more often than not that the villagers find it too tempeting to use it optimally. Water is used up at a fast rate and in the end the people demand a somewhat more durable source of water. Our experience in the desert areas suggests that imposition of control over water rights should ensure orderly use of water. The benefits of tanka are usually listed as:

- 1. Time saving, particularly for women fetching water
- 2. Improves health of productive workers
- 3. Benefits consumers in terms of taste, cleanliness, quality, etc.
- 4. Improves self reliance of the rural people
- 5. Stabilises rural employment and skills
- 6. Saves time and effort, especially for older people for whom a 10-15 km round trip with a donkey, camel, or bullock cart may be the only other alternative for meeting their water needs.
  - 7. Offiers a valuable supplementary source of water when bore holes run dry, pumps fail or fuel runs out
  - 8. Improves the living standard of the people of an area poor in groundwater resources, and

9. Is a cheaper alternative to a much more costly piped water supply scheme.

### 4. Present status of tankas

The people of this region have developed the tanka system to harness rainwater for meeting part of their daily requirements. During the past two decades, the Rajasthan State Government, as a part of its development efforts, has extended this system among smaller communities of people. Practically evey dhani now has one or more tanka for rain water harvesting mainly for drinking purposes. According to their economic conditions, people of this area have devised their own methods for constructing these structures, but still there is a lot of scope to improve them. Looking to the present status, it is obvious that the tanka system does not ensure an adequate supply of water throughout the year; this is mainly due to the meagre rainfall and inadequate catchment areas left for harnessing the runoff. On investigations, it has been found that the availability of water in a tanka ultimately depends on rainfall, supplemented with the type and size of the catchment area. The catchment areas are artificially prepared with pond silt treatment. Essentially, providing a catchment area for runoff should be sufficient for the required quantity of water from a lean rainfall year. But, here the ratios between the treated catchments and the probable runoff from lean rainfall years have not been maintained, due to which most of the tankas fail to meet the annual requirement of drinking water for the human population. The catchment areas are now meant to generate runoff to the

full capacity of *tankas* only during above normal rainfall years.

## 4. 1 Size of tanka and construction materials

Tankas constructed on individual dhani basis are circular in shape having almost similar depth and diameter, varying from 3. C0 to 4. 25 m. Since stone, as building material, is not available at all places in duny areas and as it is relatively costly, only two types of materials are at present being used in the construction of tankas.

### (i) Only lime plaster and cement plaster

After completion of excavation of earth work in the required shape and dimensions, lime mortar is used to plaster bare horizontal and vertical soil surfaces to the thickness of about 6 mm. A second layer of plaster of cement mortar is applied to a thickness of about 3 mm. The top is covered with Zizyphus numularia thorns (fig. 1). Simple lime plastering of the bare soil surface makes the useful life of a tanka limited, to the maximum extent of 3 years. In many cases of lime plastering only, the retention of water is also low due to the development of cracks in the plaster.

## (ii) Cement concrete

In a few cases, the *tankas* have been built by using cement concrete in the floor ing and in the construction of the circular walls. This type of material ensures a life span of 10-15 years for the *tankas*.

#### 4.2 Preparation of catchments

The catchments of *tankas* are made in a variety of ways using locally available sealing materials The generally used materials are pond silt, murrum, woodcoal ash, gravel, etc. The size of the catchments may vary from about 20  $m^2$  to 2 ha depending on the expected runoff and the availability of spare land. The surface scaling materials are used in the following ways :

Pond silt - After clearing the soil surface of vegetation, the land is given a smooth gradient of 3 to 4 per cent slope towards the *tanka*. On this cleared surface the pond silt obtained from nearby dry *Nadi* beds, is spread in a 3-4 cm thick layer. During the rainy season, after the first shower, this layer is compacted and made semi-impervious by a local compaction technique. The technique consists of rolling of *Crotalaria burhia* and sand. The roller technique is applied every year at the onset of monsoon.

Murrum - At places where a calcium carbonate concretion zone occurs below the soil surface at shallow depths (1. 5 to 3 m), the water proofing of soil is done through the use of these concretions locally known as murrum. After clearing the soil surface of vegetation, a thin layer (5-7 cm) of murrum is spread over it. At the onset of monsoon, sheep and goats are made to move over the murrum again and again till the surface is compacted and becomes semi-impermeable. During this process water is also sprinkled, if needed. This technique is applied every year to strengthen the tanka catchment.

Wood coal ash - Although wood coal ash is not used as the sole surface sealing material, yet it is used to repair the catchments made up of pond silt and murrum locally. The ash settles, fills the pores and makes the surface water proof.

Gravel - In certain areas, where rock exposures occur, the tanka catchments are made up of 15 to 20 cm thick compacted ballast layers. However, such type of catchments are limited in distribution, depending on the availability of gravel.

#### 5. Improved design of tanka

## 5. 1 Rainfall

The average annual rainfall in Barmer district is 264 mm with a westwardly decreasing trend. In the eastern part of the district, in Siwana tehsil, the average annual rainfall is 344 mm while in Sheo tehsil (northwest) it is 208 mm. Most of the rainfall occurs in the hot monsoon period i. e., July to September. The average number of rainy days (more than 2.5 mm per day) in a year varies from 10 to 15 Based on the available rain fall data from the Indian Meteorological Department for 50 years period 1901-50 it has been inferred that the maximum rainfall for ten years return period is about 125-150 mm while 50-75 mm of rainfall can be expected once in two years (Anonymous, 1971).

## 5. 2 How much water ? Technical versus Economic efficiency

It is simple to calculate the annual water needs of the people. Say a family consists of 6 persons; a minimum per capita per day requirement of 7 litres of water is usually considered by the villagers to be the bare minimum that one has to have to live without distress. Clearly, a family needs  $1.302 \text{ m}^3$  of water per month and requires  $15.624 \text{ m}^3$  or say  $16 \text{ m}^3$  of minimum storage to survive throughout the year solely using *tanka* water. However, in the case of unusual consumption of drinking water of say 14 lit per capita per day during the summer period of 4 months, an additional provision of  $5 \text{ m}^3$  of water has been provided in the storage capacity of *tanka*. Therefore, it may be optimal for a project to erect *tankas* of not less than 21 m<sup>3</sup> in volume though the unit cost of construction of *tankas* of such capacity is nearly 1. 5 times greater than *tankas* of larger capacities, say of 200 m<sup>3</sup>, yet economising on the construction will be a false economy if it leads to an unproductive use of water. Generally, people use more water as more becomes available.

A number of published material is available which seems to be in favour of the construction of storage tankus of smaller sizes for individual households in different countries. For example, tanks of 2.5 m<sup>3</sup> capacity have been constructed in west Java for individual households, which are, of course, too small (Doelhomid, 1982), but the local people are apparently against the communal alternative of 10 m<sup>3</sup> tanks for 4 households. Van Verkvoo rden (1982) has mentioned a few references to indicate individual and government enterpreneurship in the tank building field. Winarto (1982) noted the importance of private ownership of small sized tanks, especially as their maintenance is easier. Molvaer (1982) concluded that the distributed tanks in kenya are a great success with the people living in the area. Some other advantages of tanks meant for individual households are enumerated as follows :

- In case of community storage tanks, the dominant groups get individual supply to their homes which the poor do not receive;
- (2) Access to the new water supply might be monopolised. This




Fig. 1. Local practice of tanka construction.

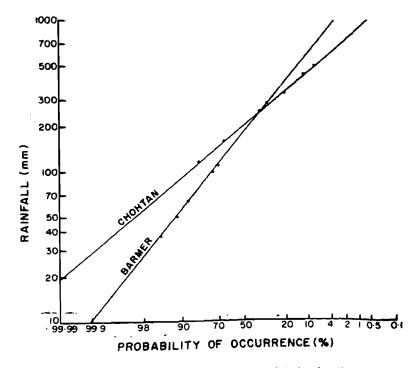


Fig. 2. Rainfall probability at chohtan and Barmer Tehsils (besed on 1961-86)

danger includes cases where the design of the project appears to cover the poor people of the scheduled castes, while the actual flow is limited and only the dominant groups get the benefits;

(3) Community tanks have generally failed through poor workmanship and high costs;

#### 5. 3 Suitable design of tanka

A tanka is usually circular or retangular in shape. The circular tanka is the most economical form of the structure and is found to be more stable as the pressure exerted by water is uniform radial pressure in all directions in the diametrical plane at right angle to the curved surface.

The successful installation of a tanka depends on the selection of site, particularly the catchment characteristics such as size, shape, topography, soil type, vegetation, etc. The size of the catchment selected, or artificially prepared should produce adequate runoff to meet the storage requirement of the tanka and at the same time it should cause minimum soil loss. Experience indicates

that a 2 ha catchment, having 2 to 3 per cent slope, on gravelly or heavy textured soil free from vegetation, is generally sufficient for a tanka of 200 m<sup>3</sup> capacity. (Prajapati et al, 1973). However, the size of the catchment area depends on dependable rainfall. For different tehsils of Barmer district, the probability curves obtained from mean annual rainfall are given in Fig. 2 and 3. The dependable rainfall has been taken as annual rainfall occurring at 60 per cent probability worked out through the Log Pearson Type III Distribution and is based on 23 years' data (1964-86). Accordingly, the catchment area required for two types of tanka in each tehsil is given in Table 1. The catchment area has been worked out by the equation :

 $A_o$ .  $P_d$ . C = m.d.  $A_o$  (1) where,  $A_o$  is catchment area.  $P_d$  is dependable rainfall, c is runoff coefficient = 0.20, m is storage coefficient - taken as unity for the *tanka*, d is the depth and  $A_o$  is the cross sectional area of the *tanka*.

hould produce adequate runoff to meet The mean annual rainfall is the he storage requirement of the *tanka* lowest, viz. 187 mm in Sheo tehail, wherend at the same time it should cause as the maximum of 321 mm is in Siwana aninimum soil loss. Experience indicates tehsil. The rainfall probability at 60 Table 1. Design parameters for *tanka* in *Barmer* district.Western Rajasthan, India.

	Tehsils				
	Barmer	Sheo	Chohtan	Siwana	Pachpadra
1. Mean annual rainfail, mm	266	187	233	321	214
2. Dependable rainfall, mm (60% of					
probability)	148	134	175	253	146
3. Catchment area m <sup>2</sup> per m <sup>3</sup> of runoff	34	37	29	20	34
<ol> <li>Catchment area, m<sup>3</sup> for 200 m<sup>3</sup> capacit tanka</li> </ol>	y 680)	7400	5800	4000	6800
5. (i) Catchment area, m <sup>3</sup> f or 21 m <sup>3</sup>					
capacity tanka	714	777	609	420	714
(ii) and diameter, m	30.2	31.5	27.9	23.1	30.2

per cent of the mean annual rainfall varies from 134 to 253 mm in the different *tehsils*. Accordingly, the required catchment area per m<sup>3</sup> of runoff worked out to be 20-37 m<sup>2</sup>.

After selection of site and size of the catchment, it is imperative to carry out some minor treatments in the catchment for augmenting runoff. These treatments may be such as construction of earthen diversion bunds, removal of vegetarion where practical, increasing the land slope, compacting the soil, spreading and ramming of a layer of murrum or silt-clay which results in reduction in the intake rates of the soil.

#### 5.4 Constructional details

The constructional details are given in Fig. 4 and 5. However, special emphasis have to be given on the following aspects.

Special care is required to ensure against any cracks and leakage from the floor and walls of the structure. This can be achieved by providing a sufficiently thick (22 cm) cement concrete flooring and a 12-15 mm thick cement plaster on the walls, incorporated with water proofing compounds, or with one per cent soap solution in water (soap soluation forms insoluble fillers on reaction with cement). Proper cementing of joints in the super structure should also be eusured, especially when further construction on a half finished work is resumed after the lapse of a few days.

The inlets and outlets in a tankashould be placed 3 cm below the ground level and must be provided with vertical iron bars, 5 to 7 cm apart and expanded metal to prevent entry of floating debris, and birds and reptiles etc. which attempt to approach the water, usually drop inside the *tanka* and spoil the water.

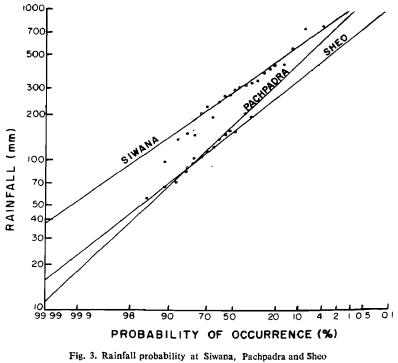
In the case of 200 m<sup>3</sup> tanka, silt collecting gutters have been found to be very effective in settling down the suspended sediment and preventing small poisonous insects like scorpions, etc., from entering the tanka. The inward sloping cement concrete apron around the tanka with about 3 per cent slope helps in collection of even meagre runoff. The masonry checkwall about 50 cm high constructed across the apron also helps the water to enter into the tanka. Although it may not be absolutely necessary, thorn fencing may be provided around the catchment area to minimise pollution of the tanka water with livestock wastes and other dirts.

#### 5.5. Maintenance and After care.

At least once in a year cleaning of a tanka, ramming of its catchment, and painting of the inlets and the outlets is a must for keeping the tanka in good condition. Also desilting of the tanka is necessary, and may be taken up before the onset of the monsoon. Periodical use of oxidising agents like potassium permanganate will prevent the growth of microscopic organisms, and development of bad taste, odour and colour of the water. Alum helps in settling the dirt in suspension. At least a few cm of water column should always be maintained in the tanka to avoid development of cracks, etc.

#### CONCLUSION

The study revealed that the traditional practice of water harvesting in the form of *tanka* must have played an important role in meeting the drinking



(based on 1961-86)

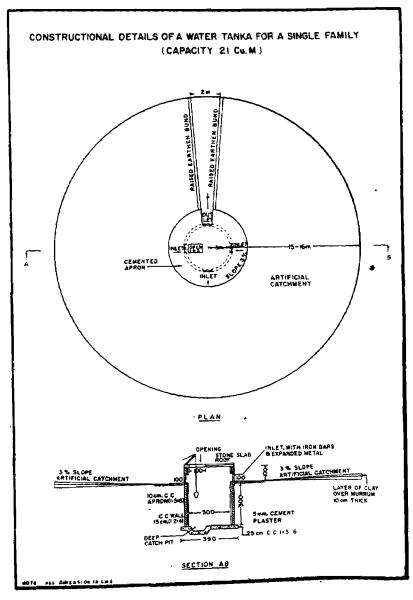


Fig. 4,

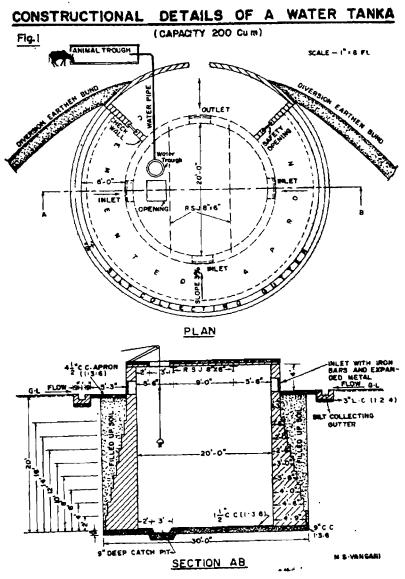



Fig. 5.



Improved Tanka,

water requirement of the desert people in the past. However, at present the *tanka* alone is not capable of meeting the increased demand for drinking water of the burgeoning population.

It can at best be viewed as an important component of an integrated drinking water supply scheme involving other water sources viz., well, pipeline supply, *nadi* etc. Hence, *tankas* will continue to play an important role now and in the future to meet the drinking water demands of the rural populace, especially for people living in scattered *dhanis*.

#### REFERENCES

Anonymous (1971). Frequency tables of daily rainfall of 342 selected stations (India). Memoirs of the Indian Metéorological Department. Vol. XXXII Part-11, pp. 29-375

- Doel Hon.id, S. (1982). Rainwater cistern system in Indonesia. In : Honolulu.
- Marwar Ra Pargana Re Viget Part I. Rajasthan South Sansthan, Jodhpur.
- Molvaer, R.K. (1982). Processes of change involving appropriate technology. UNICEF CARU, Nairobi, Kenya.
- Prajapati, M.C., Vangani, N.S., and Ahuja, L.D. (1973) 'Tanka' can be the answer in the rangelands of Western Raiasthan, *Indian Farming*.
- Van Verkvoorden, R. (1982). Rainwater collectors for villages in west Java, Indoneisa. In : Honolulu.
- Winarto (1982). Rural rainwater cistern design in Indonesia. In Honolulu.

## APPENDIX

6.1 Estimated cost of a Tanka capacity 200 m<sup>3</sup>. (For Schools, Hospitals, Dispensaries, Panchayatghars, etc)

	saries, ranchayatghais, etc)	
<u>S.</u> N	No Particulars	Quantity Rate Unit Amount Rs.
1.	<ul> <li>a. E/w in excavation in ordinary soil other than blown sand like vegetation or organic soil, turf, sand silt loam, mud, peat or mixture of those of and similar material (yield upto the ordinary application of shovel phawarh rake or other ordinary digging implement) complete with lead upto 25 m and lift upto 1.6 m</li> <li>b. Add extra of additional lift of 1.5 m for 1.5 to 3 m</li> <li>cdo- for 3 m to 4.5 m</li> </ul>	427.4 cum 4.20 cum 1795.08 100.13 cum 0.60 cum 60.08 100.13 cum 1.20 cum į20.15
2.	<ul> <li>ddo- for 4.5 m to 6 m</li> <li>(a) P. &amp; L c. c. (1:2:4)</li> <li>(b) P. &amp; L c. c. (I. S 456) 1978 m 10</li> <li>(1:3:6) grade with crusher broken grit maximum size 20mm or below by means of manually</li> </ul>	155.15 cum 1.80 cum 207.27 1.48 cum 125.00 cum 185.00 19.6 cum 41.50 cum 8134.00
3.	C. R. stone masonary in lime sand mortar mix (1:2)	134.21 cum 152.00 cum 20399.92
4. `	S & F. R. S Joists 8" x 6"	.600 kgs 8.30 Kg 4980.00
5.	P & L Soor sagar white stone	_
б.	patty (M <sub>15</sub> ) c. c. (1:2:4) flooring with crusher broken chips of required size without glass strips in joints	35.85 sqm 40.00 Sqm 1434.00
7.	complete 25 mm thick. 25 mm thick cement bajri plaster (1:3) ratio finished with flooring neat cement	35.85 sqm 15.00 sqm 537.75 701 sqm 22.00 sqm 15422.00

S No	Particulars		Quantity Rat	te Unit Amount Rs.
8.	S & F 0. 71 mm thic C. G. I sheet door in 40 x 40 x 6 mm. Sui with flat iron 40 x 6 r rivets/bolts/nuts/hooks te with red oxide/equi 2 coats	L iron frame tably braced nm including s etc. comple	1.12 sam	300.00 sqm 366.00
9.	S & F. including fa	brication of	1.12 3911	500.00 sqm 500.00
2.	plain bars/other plain			
	to steel frame for inle	et and outlets	4 nos L.	S 50/- each 200.00
10.	S & F angle iron fram Note: The rates are b		1 No L.	S. 300.00
	BSR of January 1986		То	tal 54111.2
				ay 55000.00
	Annual cost analysis:			
	1. Cost of structure R	s. 55000 00		
	2. Life of structure 20			
	3. Depreciation i. e A $ACRF = \frac{i(1 - \frac{i}{\sqrt{1 - \frac{i}{1 - \frac{i}{1 - \frac{i}{1 - \frac{i}{\sqrt{1 - \frac{i}{1 - \frac{i}}}}}}}}}}}}}}}}}}}}}}}}}}}}}}}}}}}}$		5% per annum	
	where $i = 0.015$ c = 55000			
	n = 20 Therefore, ACRF =	(1 + 0.015)	$\frac{(0.015)^{20}}{2^{20}-1} \times 5.$	5000
~	= Rs. 32	• • • •		
Cost of Construct	Cost toward tion amortization	Annual operation cost	Maintenance cost @ 2%	Annual interest @ 10.5%
55000.0	3209.39	Nil	1100.00	5775.00
Tota	l annual cost Rs. 10084.	39		
Hene	the cost per cum of w	ater Rs. 50.42		
i.e co	ost per litre = Rs. $0.05$			

S.N	o. Particulars	Quantity	Rate	Unit	Amount Rs
1.	Earthwork in exacavation	34.883	5.00	cum	174.42
	in tank and apron	cum			
	a. add extra for lift beyond	12.912	0 60	cum	7.74
	1.5 m	cum			
	(i) 12-912 cum	3.67 <b>3</b>	1.20	cum	, 3.62
	(ii) 3.673 cum				
2.	a. clay layer over murrum	30.806	5.50	cum	169.43
		cum			
	b. Transportation with	30.806	14.20	cum	437.45
	lead at 4 km	cum			
	c. Loading and unlding	30.806	4.75	cum	146.32
	charges	cum	•		
	d. Labour charges for				200.00
_	spreading to proper grade L.S				
3.	Cement concrete (1:3:6) at	4.566	415.00	cum	1894.89
	base and apron	cum			
_	(3.212 + 1.354) = 4.565 cum		<b>.</b>		2050.00
4.	Cement concrete wall (1:2:4)	6.035	540.00	cum	3258.90
	or stone masonry in cement mortar (1:6)				
5.	Stone slab roofing	7.608	110.00 m		836.88
6.	Opening with iron bars and expanded metal	4 Nos	100	1 No	400,00
7.	Mis. items like G.I. sheet cover etc L.S		L.S		400.00
	BROOT COVER OLD ELD			Total	7929.65
				say R	s. 8000=00
	Note: The rates are based on the PWD January, 1986	BSR		-	
	Annual cost analysis :				
	•	Rs. 800	20		
	<ol> <li>cost of structure</li> <li>Life of structure</li> </ol>		year		
	<ol> <li>2. Life of structure</li> <li>3. Depreciation i.e Amortization</li> </ol>		year 6 per anno	m	
	ACRF = $\frac{i(1+i)n x c}{(1+i)n^{-1}}$	1.5 /		<u>л</u> ш	
	where $i = 0.015$				
	c = 8000				
	n = 20				

6.2 Estimated cost of construction of tanka 21.00 cum. (For individual families)

Therefore, AC		-0.015) 20 X 8000 1 + 0.015) <sup>20-1</sup>		
Cost of construction	Cost towards Amrotization	Annual Opera- tion cost	Main tenance cost @ 2%	Annual interest @ 10 5%
Rs. 8000.00	Rs. 466 82	NIL	Rs. 160.00	Rs. 840.00
Hence t	nnual cost = Rs. the cost per cum = per litre = Rs, 0. Say Rs. 0.			

# **CAZRI** Publications

No. 1	Desert ecosystem and its im- provement, pp. 1-387 (1974)	Edited by H.S. Mann
No. 2	Proceedings of Summer Institute on Rodentology (Mimeo', pp. 1-363. (1975)	Edited by Ishwar Prakash
No. 3	Solar energy utilization re- search (Mimeo), pp. 1-48 (1975)	by H.P. Garg
No. 4	Rodent pest management - pri- nciples and practices, pp. 1-28 (1976)	by Ishwar Prakash
No. 5	White grubs and their mana- gement, pp. 1-30 (1977)	by S.K. Pal
No. 6	The amazing life in the indian desert, pp. 1-18 (1977)	by Ishwar Prakash
No. 7	Geomorphological investiga- tions of the Rajasthan desert, pp. 1-4. (1977)	by Surendra Singh
	Proceedings of Summer Institu- te on "Resource inventory and landuse planning", pp. 1-373 (1977)	Edited by K.A. Shankarnarayan
No. 9	Land use classification system in Indian arid zone, pp. 1-43 (1978)	by Amal Kumar Sen
No. 10	Ecology of the Indian desert gerbil, <i>Meriones hurrianae</i> , pp. 1-88 (1981)	by Ishwar Prakash

12

- No. 11 Khejri (Prosopis cineraria) in the Indian desert-its role in agroforestry, pp. 1-78 (1980)
- No. 12 The goat in the desert environment, pp. 1-26 (1980)
- No. 13 Bordi (Zizyphus nummularia)---A shrub of the Indian arid zone-its role in silvipasture, pp. 1-93 (1981)
- No. 14 Sheep in Rajasthan, pp. 1-38 (1981)
- No. 15 Water proofing of field irrigation channels in desert soils, pp. 1-23 (1982)
- No. 16 Termite pests of vegetation in Rajasthan and their management, pp. 131 (1981)
- No. 17 Water in the eco-physiology of desert sheep, pp. 1-42 (1981)
- No. 18 Ground water atlas of Rajasthan, pp. 161 (1983)
- No. 19 Agro demographic Atlas of Rajasthan, pp. 1-63 (1983)
- No. 20 Soil and moisture conservation for increasing crop production in arid lands, pp. 1-42 (1983)
- No. 21 Depleted vegetation of desertic habitats : studies on its natural regeneration, pp. 1-32 (1983)
- No. 22 Prosopis juliflora (Swartz) D.C. a fast growing tree to bloom the desert, pp. 1-21 (1983)

Edited by H.S. Mann and S.K. Saxena

by P.K. Ghosh and M.S. Khan

Edited by H.S. Mann and S.K. Saxena

- by A.K. Sen, P.K. Ghosh, K.N. Gupta and H.C. Bohra
- by K.N.K. Murthy, V.C. Issac and D.N. Bohra

by D.R. Parihar

- by P.K. Ghosh and R.K. Abichandani
- by H.S. Mann and A.K. Sen
- by A.K. Sen and K.N. Gupta

by J.P. Gupta

by Vinod Shankar

by K.D. Muthana and G D. Arora

- No. 23 Arid zone forestry (with special reference to the Indian arid zone), pp. 1-48 (1984)
- No. 24 Agro-forestry in arid and semi arid zones, pp. 1-\_95 (1984)
- No. 25 Israeli babool: Marusthal ke liye labhdayak vraksh (Hindi), pp. 1-14 (1985)
- No. 26 Desert environment : Conservation and management, pp. 1-124 (1986)
- No. 27 Agro-forestry : A judicious use of desert eco-system by man, pp. 1-40 (1986)
- No. 29 Grazing resources of Jaisalmer district : ecology and developmental planning with special reference to sewan grasslands, pp. 1-92 (1987)
- No. 29 Grasshopper pests of grazing land vegetation and their management in Indian desert, pp. 1-56 (1987)
- No. 30 Improvement and grazing management of arid rangelands at Samdari and Jodhpur, pp. 1-39 (1987)
- No. 31 Marukshetra ke Kccre va bimariyan aur unki roktham, pp. 1-43 (1987)
- No. 32 Package of practices for cultivation of Jojoba (Simmondsia chinenis) in arid zone, pp. 1-19 (1987)

by H.S. Mann and K.D. Muthana

by K.A. Shankarnarayan

by L.N. Harsh and H.C. Bohra

by K.A. Shankarnarayan and Vinod Shankar

by S.P. Malhotra, H.S. Trivedi and Y.N Mathur

by Vinod Shankar and Suresh Kumar

by D.R. Parihar

S.K. Sharma

by Satyavir, M.P. Singh and Satish Lodha

L.N. Harsh, J.C. Tewari, Dalip Singh Patwal and G.L. Meena

## SOME OTHER PUBLICATIONS FROM CAZRI

- Anonymous (1964). Recent developments in Rajasthan, CAZR1/Govt. of India, pp. 1-155.
- Kaul, R.N. ed. (1970). Afforestation in arid zones. Dr. W. Junk, b v., The Hague, 1-435.
- Anonymous (1971). Proceedings of 1964 Jodhpur Symposium on the "Problems of Indian arid zone." Govt. of India, New Delhi, 1-495.
- Sen, A.K. (1972). Agricultural Atlas of Rajasthan, ICAR, New Delhi, pp. 1-51.
- Fitzwater, W.D. and Prakash, I. (1973). Hand book of vertebrate pest control. ICAR, New Delhi, 2nd ed. (1978), pp. 1-95.
- Barnett, S.A. and Prakash, 1. (1975) Rodents of economic importance in India. Arnold—Heinemann, New Delhi, 1-175.
- Gupta, R.K. and Prakash, I. (1975). An environmental analysis of Thar desert. English Book Depot Dehra Dun, 1-484.
- Prakash, I. and Ghosh, P.K. eds. (1975) Rodents in Desert Environments. Dr W. Junk, b.v., The Hague, 1-624.
- Anonymous (1977). Arid zone research in India (Silver Jubilee, 1952-1977), CAZRI.
- Malhotra, S.P (1977). Socio-economic structure of population in arid Rajasthan, CAZRI, pp 1-51.
- Muthana, K D. (1977). Improved techniques for tree plantation in the arid zone. CAZRI, pp. 1-22.
- Taneja, G.C. (1978). Sheep husbandry in India. Orient Longman Ltd. New Delhi, pp. 1-159.
- Muthana, K.D. and Arora, G.D. (1979). Acacia tortilis (rom.) A promising fast growing tree for Indian arid zone. CAZRI, pp. 1-99.
- Singh, S.D. and Mann, H.S. (1979). Optimisation of water use and crop production in an arid region. CAZRI, pp. 1-88.
- Mann, H.S. ed. (1980). Arid zone research and development, Scientific Publishers, Jodhpur, 1-531.
- Paroda, R.S., Mann, and Verma, C.M. (1980). Management of Indian arid rangelands. CAZRI, pp. 1-38.
- Anonymous (1983). Progress in arid zone research : 1952-1982. CAZRI, pp. 1-65.